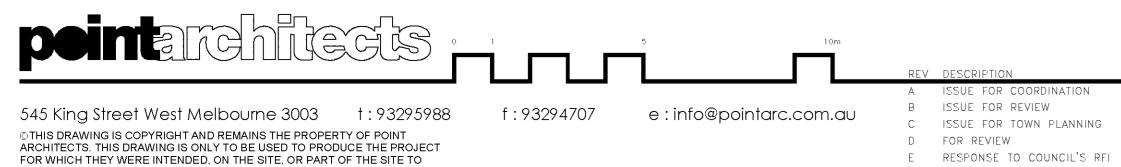
Attachment 1: 410 & 412 Haughton Road, Clayton

STUDENT ACCOMMODATION 410-412 HAUGHTON ROAD, CLAYTON VIC 3168

TOWN PLANNING

SHEET NO.	SHEET NAME
CS000	COVER SHEET
SA001	SITE ANALYSIS
SA002	DESIGN RESPONSE
TP101	PROPOSED GROUND FLOOR PLAN
TP102	PROPOSED LEVEL 1 FLOOR PLAN
TP103	PROPOSED LEVEL 2 FLOOR PLAN
TP104	PROPOSED LEVEL 3 FLOOR PLAN
TP105	PROPOSED LEVEL 4 FLOOR PLAN
TP106	PROPOSED ROOF PLAN
TP200	PROPOSED ELEVATIONS SHEET 1
TP201	PROPOSED ELEVATIONS SHEET 2
TP202	STREETSCAPE ELEVATION
TP300	SECTIONS-1
TP301	SECTIONS-2
TP400	SHADOW DIAGRAMS 9AM & 12PM
TP401	SHADOW DIAGRAMS 2PM & 3PM
TP500	3D RENDER-1
TP501	3D RENDER-2
TP502	3D RENDER-3
TP503	3D RENDER-4
TP504	3D RENDER-5
TP505	3D RENDER-6
TP600	TYPICAL LAYOUTS- TYPE A, B & C

WHICH THE DESIGN RELATES.



EV DESCRIPTION ISSUE FOR COORDINATION ISSUE FOR REVIEW ISSUE FOR TOWN FLANNING D FOR REVIEW

ADVERTISED COPY - CITY OF MONASH This copied document is made available for the sole purpose of enabling its consideration and review as part of a planning process under the Planning and Environment Act. The document must not be used for any purpose which may breach copyright.

DEVELOPMENT SUMMARY:	
SITE AREA:	1254 SQM
GROUND FLOOR: 4 X STUDENT ACCOM. ROOMS	
LEVEL-1: 20 X STUDENT ACCOM. ROOMS	
LEVEL-2: 20 X STUDENT ACCOM. ROOMS	
LEVEL-3: 13 X STUDENT ACCOM. ROOMS	
LEVEL-4: COMMUNAL OPEN SPACE- 90 SQM	
OVERALL 57 ROOMS	
TOTAL CAR PARKS: 14	

SCHEDULE OF BEDS / ROOMS:					
	ROOMS	BEDS			
GROUND	4	4			
LEVEL-1	20	24			
LEVEL-2	20	22			
LEVEL-3	13	17			
TOTAL	57	67			

	G.F.A. (SQM)	N.S.A. (SQM)
GROUND	401.6	99.3
LEVEL-1	722.3	623.6
LEVEL-2	662.6	565.9
LEVEL-3	478.6	413.5
LEVEL-4	112.1	-
TOTAL	2377.2	1702.3

TOWN PLANNING

STUDENT ACCOMMODATIO 410-412 HAUGHTON ROAD, CLAYTON VIC 3168

PROJECT

02.07.2019 ΥK YK EG 05.07.2019 YK EG 06.09.2019

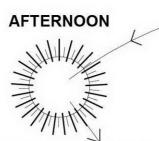
CHK DATE


27.06.2019

YK EG 10.09.2019

	TITLE	DRAWN	SCALE	PLOT DATE	JOB No.
N	COVER SHEET	ΥK	@ A1	05.07.2019	984
				DWG NG	

ADVERTISED COPY - CITY OF MONASH Environment Act.





pointarchitedis -

545 King Street West Melbourne 3003 t : 93295988 f:93294707 © THIS DRAWING IS COPYRIGHT AND REMAINS THE PROPERTY OF POINT ARCHITECTS. THIS DRAWING IS ONLY TO BE USED TO PRODUCE THE PROJECT FOR WHICH THEY WERE INTENDED, ON THE SITE, OR PART OF THE SITE TO WHICH THE DESIGN RELATES.

e : info@pointarc.com.au

A ISSUE FOR REVIEW B ISSUE FOR TOWN PLANNING

TOWN PLANNING

PROJECT

STUDENT ACCOMMODATION 410-412 HAUGHTON ROAD, CLAYTON VIC 3168

YK 02.07.2019 YK EG 05.07.2019

LOCATIONS IN PROXIMITY TO SITE

LOCATION	NS IN P	ROXIMITY TO SITE
18.73 km	R	MELBOURNE CBD (GPO)
00.26 km	$\overline{\langle}$	CLAYTON METRO STATION
00.26 km	R	CLAYTON RD BUS STOP
00.25 km	K	CLAYTON ROAD
00.24 km	\leftarrow	ANZ BANK
00.22 km	\checkmark	COMMONWEALTH BANK
00.26 km	K	CLAYTON SHOPPING PLAZA
00.41 km	V	COLES CLAYTON SUPERMARKET
00.35 km	R	AUSTRALIA POST
00.40 km	V	CALTEX PETROL STATION
00.32 km	\checkmark	BP PETROL STATION
00.67 km	\uparrow	MONASH MEDICAL CENTRE
01.20 km	1	MONASH UNIVERSITY, CLAYTON CAMPUS
02.35 km	R	HUNTINGDALE GOLF CLUB
00.85 km	7	FREGON RESERVE
00.45 km	\checkmark	CLAYTON LIBRARY
00.66 km	\leftarrow	GOODSTART EARLY LEARNING CENTRE
02.36 km	5	OAKLEIGH SOUTH PRIMARY SCHOOL
00.70 km	~	CLAYTON POLICE STATION



A - HAUGHTON ROAD - CALYTON RAILWAY STATION



B - 408 HAUGHTON RD

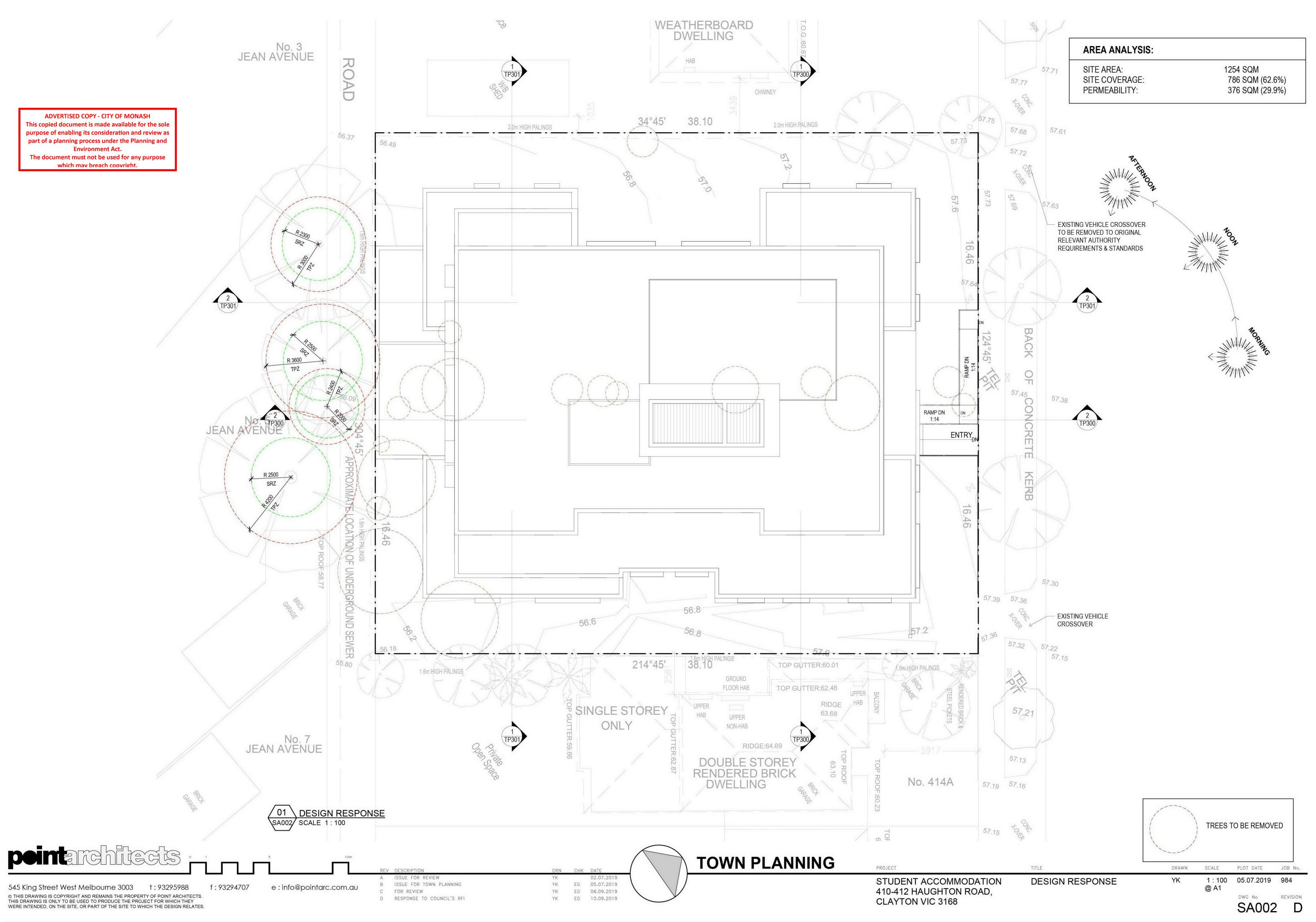


C - 414 HAUGHTON RD



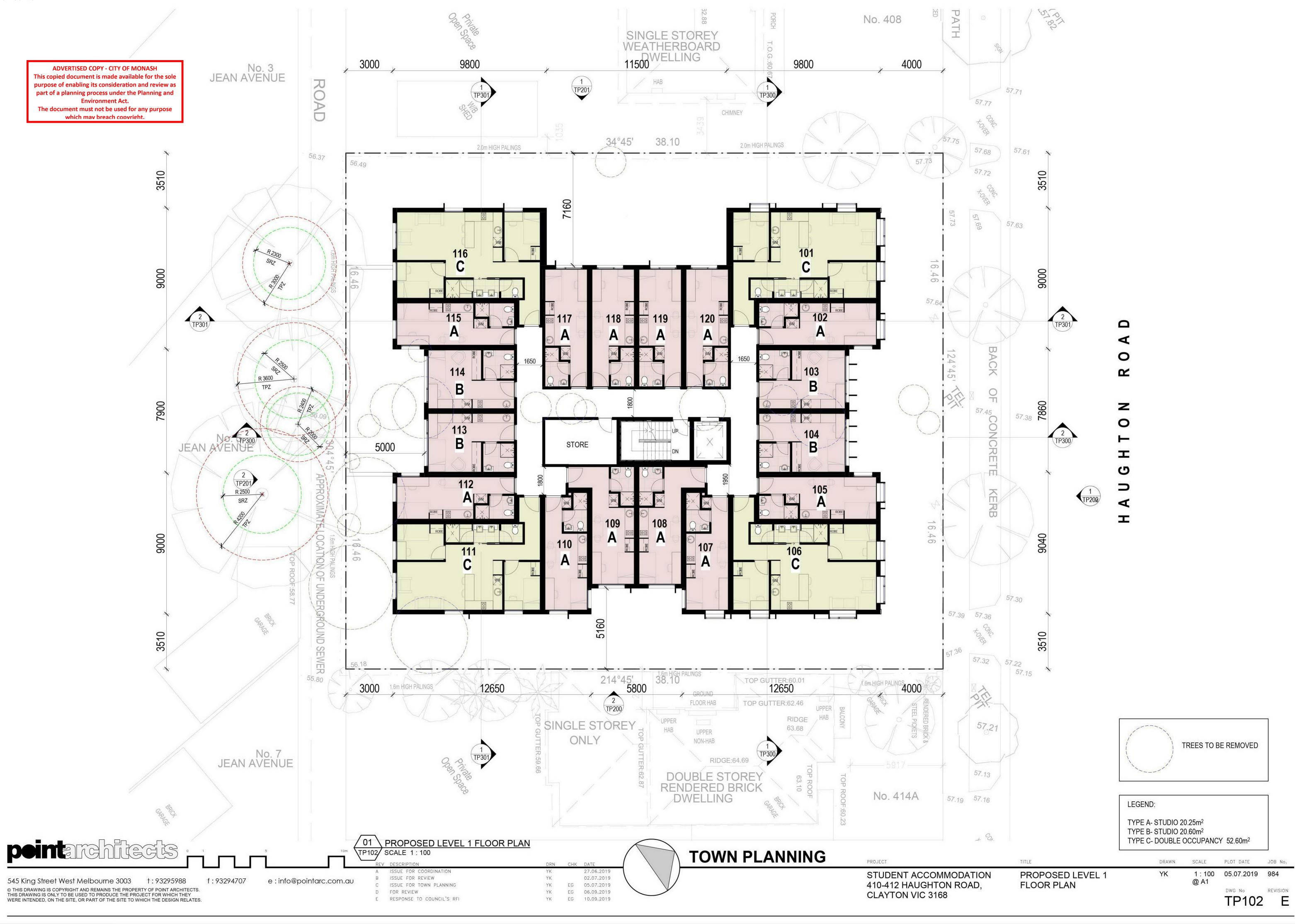
D - 416B HAUGHTON RD

TITLE DRAWN SCALE PLOT DATE JOB No. SITE ANALYSIS GB 05.07.2019 984 As indicated @ A1 DWG No REVISION SA001 B



D19-400425

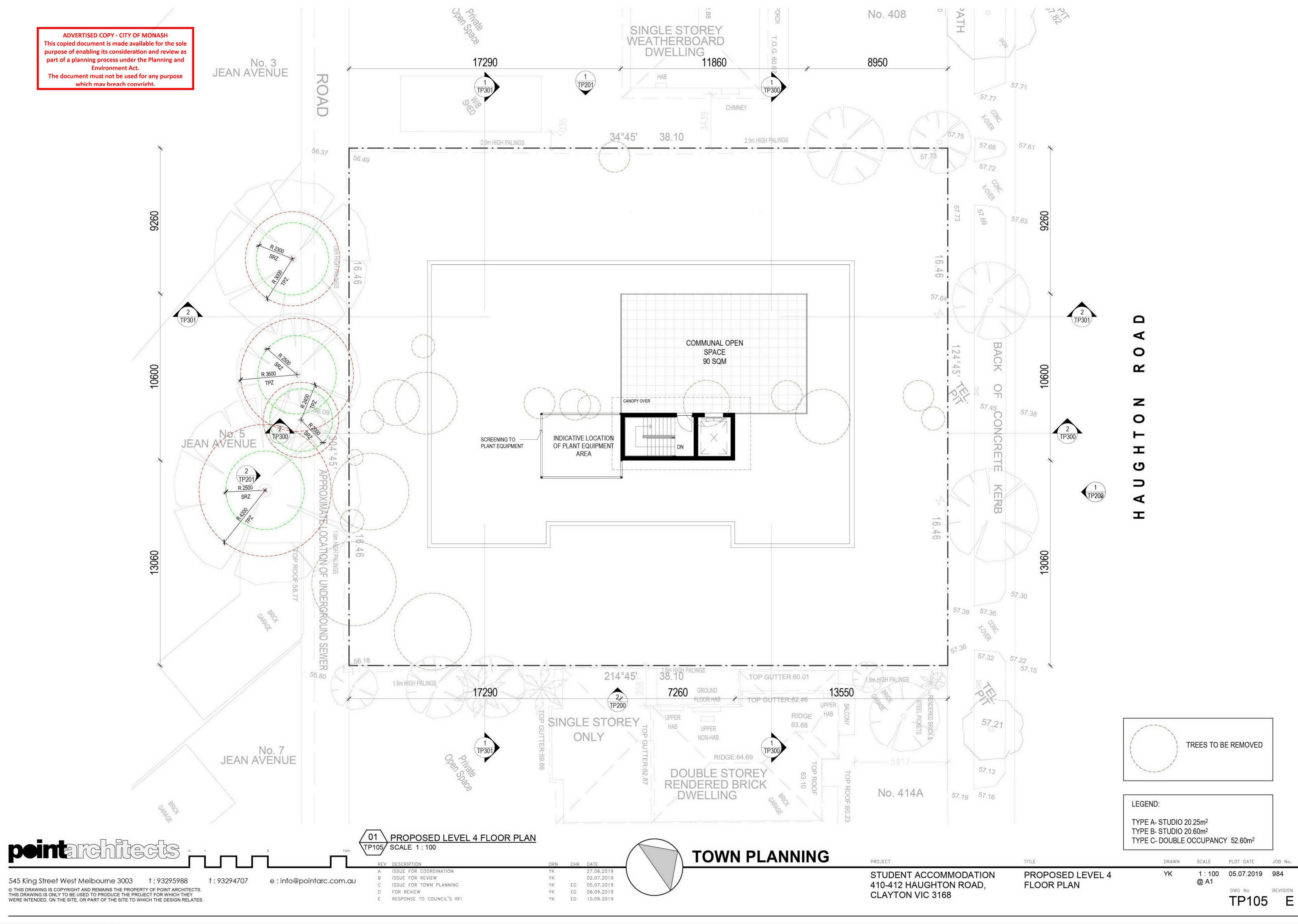


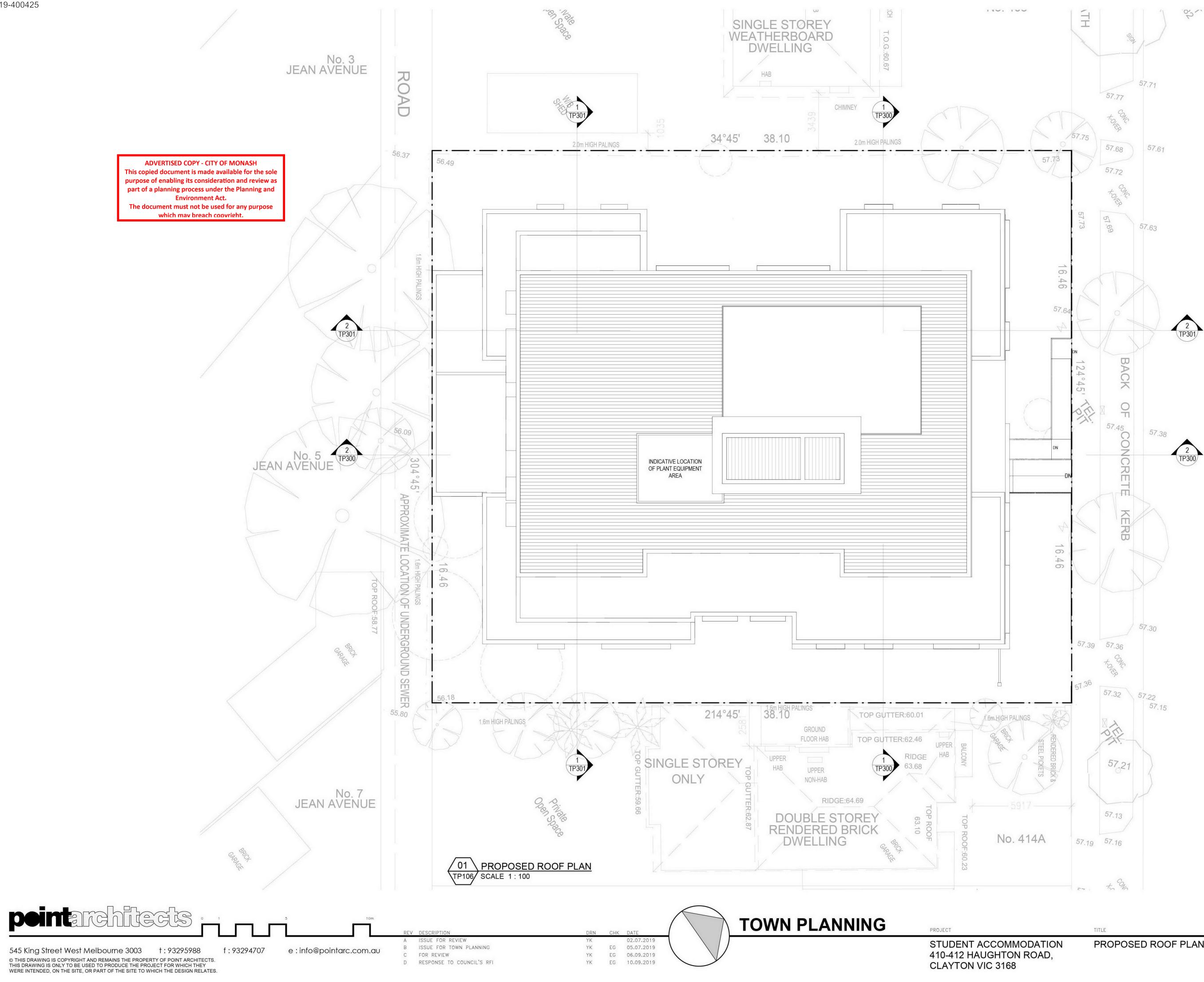




D19-400425



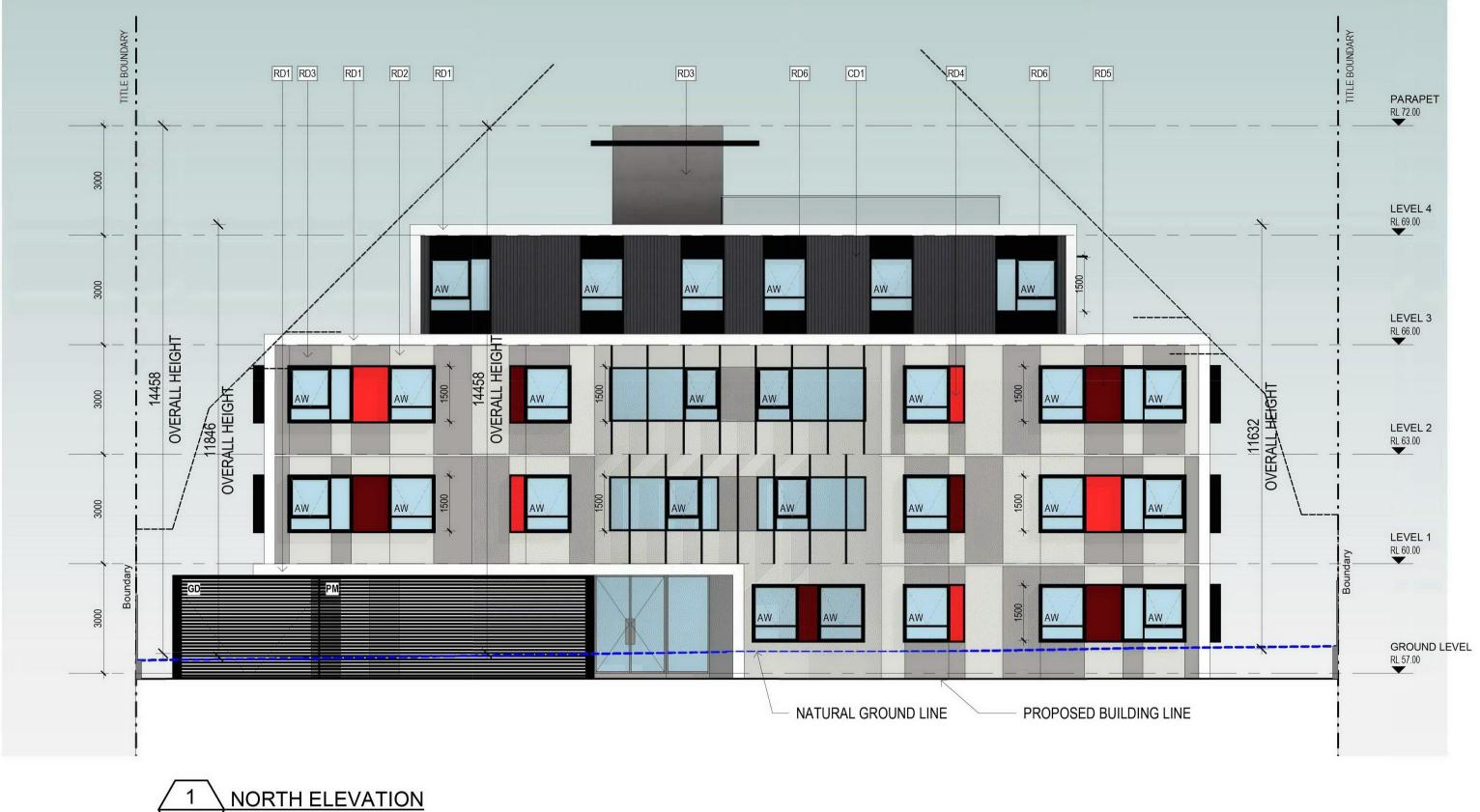




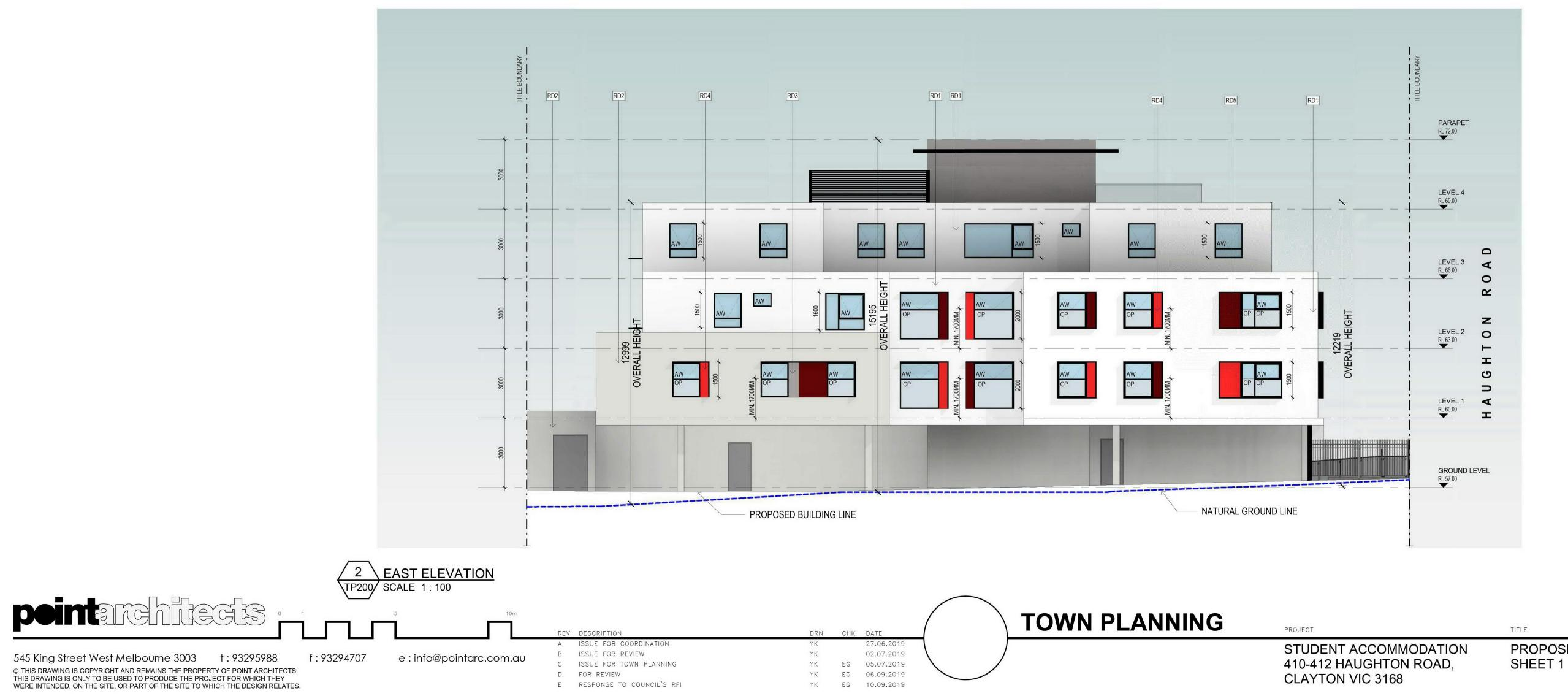


	TITLE	DRAWN	SCALE	PLOT DATE	JOB No.
N	PROPOSED ROOF PLAN	YK	1 : 100 @ A1	05.07.2019	984
				DWG No	REVISION
				TP106	D

D19-400425





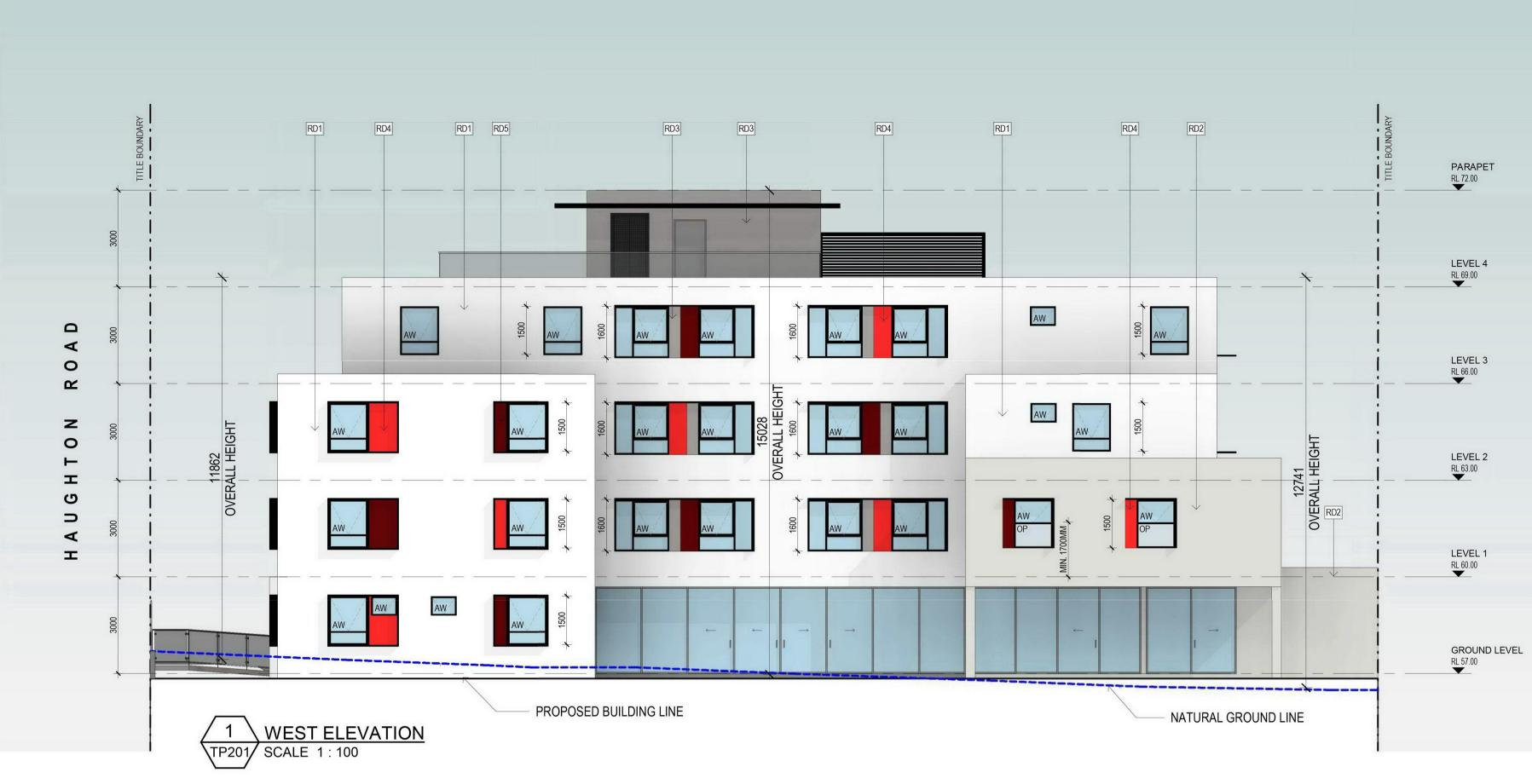


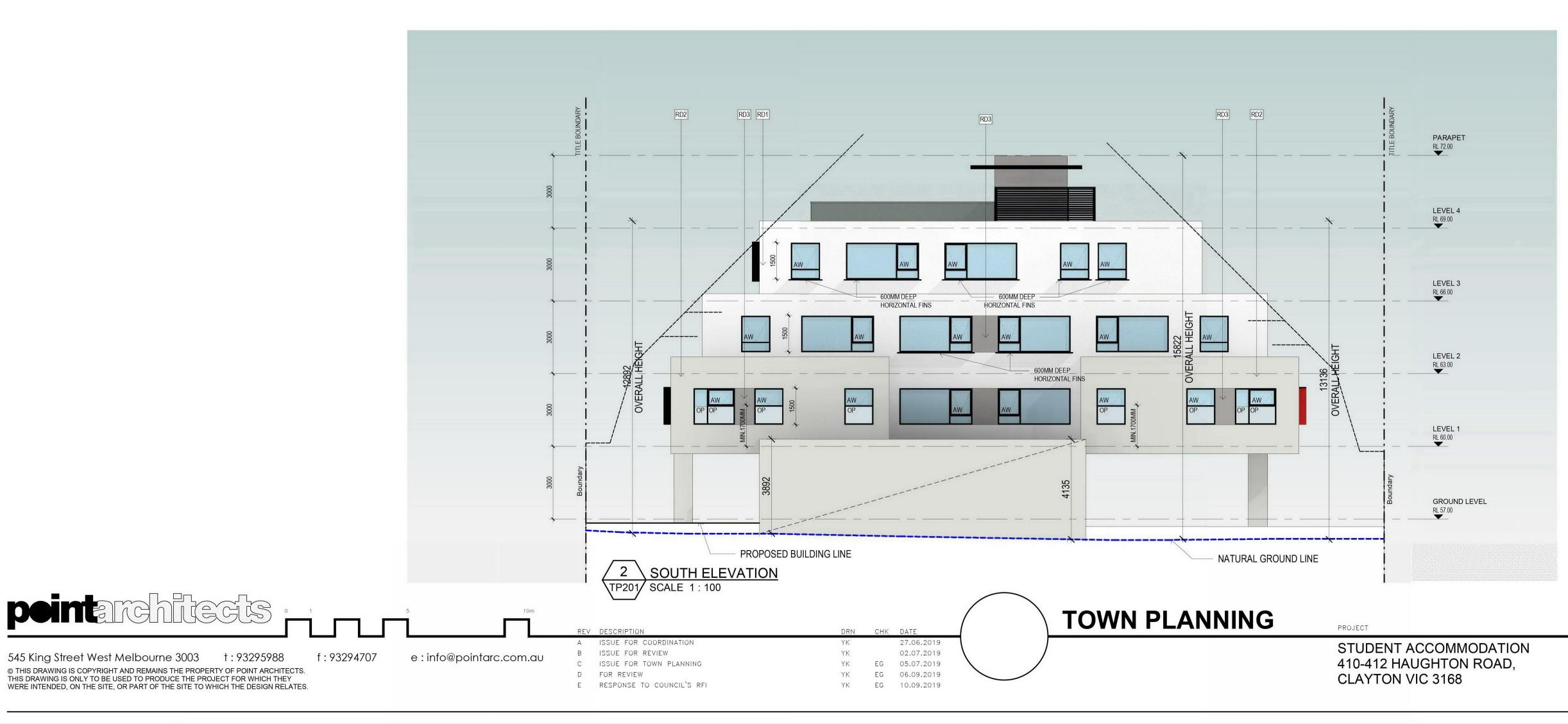
545 King Street West Melbourne 3003 t: 93295988 © THIS DRAWING IS COPYRIGHT AND REMAINS THE PROPERTY OF POINT ARCHITECTS. THIS DRAWING IS ONLY TO BE USED TO PRODUCE THE PROJECT FOR WHICH THEY WERE INTENDED, ON THE SITE, OR PART OF THE SITE TO WHICH THE DESIGN RELATES.

ADVERTISED COPY - CITY OF MONASH This copied document is made available for the sole purpose of enabling its consideration and review as part of a planning process under the Planning and **Environment Act.** The document must not be used for any purpose which may breach copyright.



pointarchitects





ADVERTISED COPY - CITY OF MONASH This copied document is made available for the sole purpose of enabling its consideration and review as part of a planning process under the Planning and **Environment Act.** The document must not be used for any purpose which may breach copyright.

MATERIAL SCHEDULE

	MATERIAL SCHEDULE					
		RD1	RENDER FIN COLOUR_DL	ISH ILUX 'LEXICON QUA	RTER' OR SIMILAR	
		RD2	RENDER FIN COLOUR_DL	ISH ILUX 'LYTTELTON' C	DR SIMILAR	
		RD3	RENDER FIN COLOUR_DU	ish Ilux 'stepney' or	SIMILAR	
		RD4	RENDER FIN COLOUR_RE	ISH D or similar		
		RD5	RENDER FIN COLOUR_DA	ish RK Red or similai	R	
		RD6	RENDER FIN COLOUR_DU	ish Ilux 'Black' or Sii	MILAR	
		CD1	COLOBOND COLOUR_CC	CLADDING DLORBOND 'MONUM	ENT' OR SIMILAR	
		PM	PERFORATE	D METAL PANEL		
		GD	PERFORATE	D METAL GARAGE	DOOR	
		F1	METAL FRO	NT FENCE		
		WIN	aluminium Frame_bla	WINDOW CK		
		GL1	glazed Win Finish_Cle/			
		OP	OPAQUE GL MIN. 1700MM	ASS 1 High From Flooi	R LEVEL	
		AW	AWNING WIN	IDOW (OPENABLE)		
	L		DRAWN	SCALE	PLOT DATE	JOB
DSED ELEV	ATIONS		YK	1 : 100	05.07.2019	984
EET 2				@ A1	DWG No	REVI

DWG No

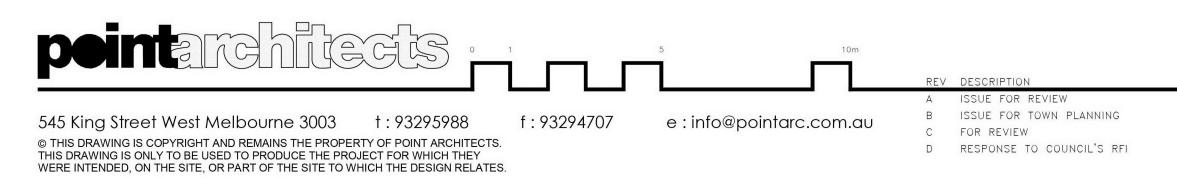
TP201

REVISION

Ε







ADVERTISED COPY - CITY OF MONASH This copied document is made available for the sole purpose of enabling its consideration and review as part of a planning process under the Planning and Environment Act.

The document must not be used for any purpose which may breach copyright.

DRN CHK DATE

YK EG 05.07.2019

YK EG 06.09.2019

YK EG 10.09.2019

ΥK

02.07.2019

SUBJECT SITE



PROJECT

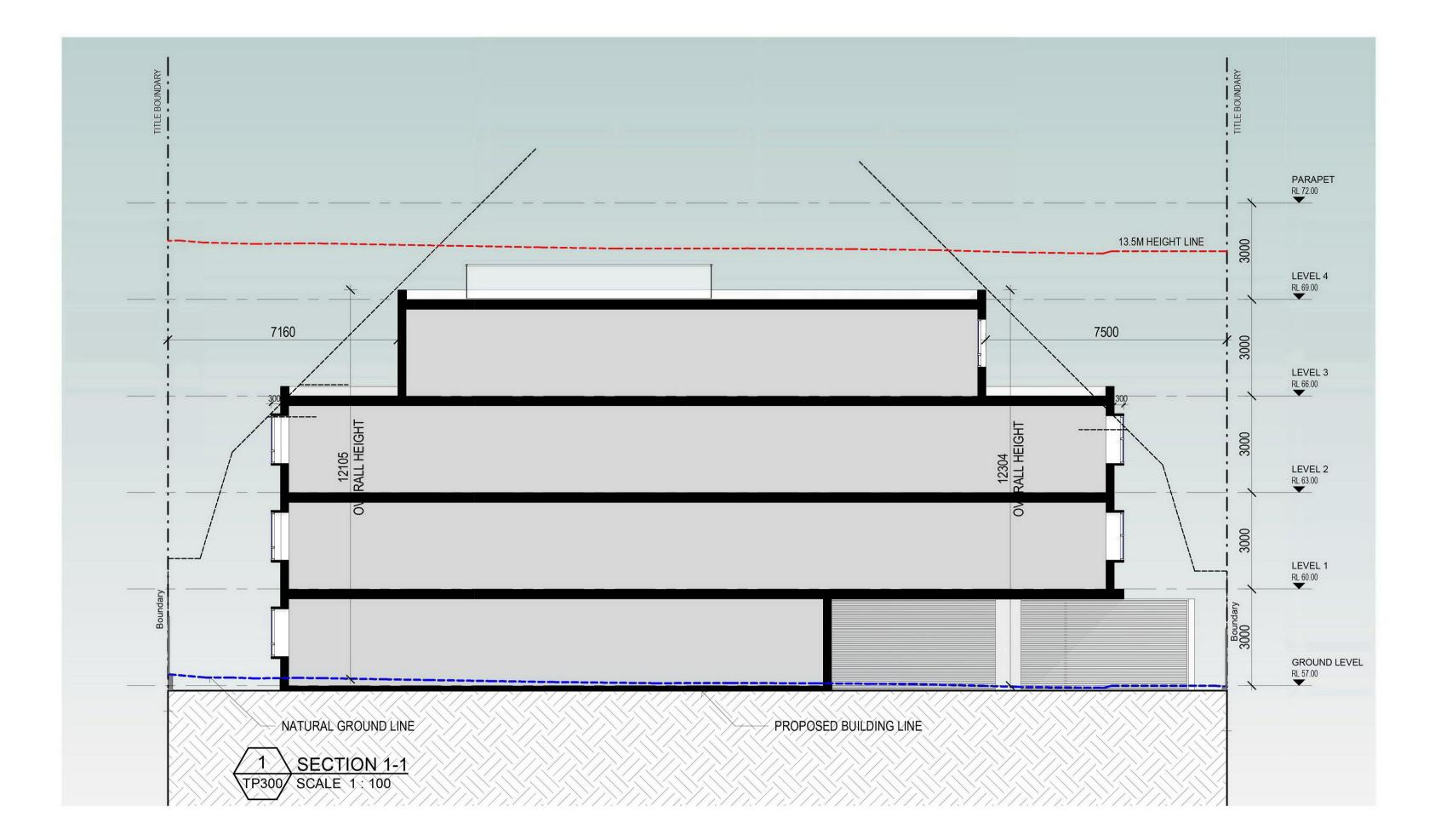
TITLE	DRAWN	SCALE	PLOT DATE	JOB No.
STREETSCAPE	YK	1 : 200 @ A1	05.07.2019	984
LEEVATION			DWG No	REVISION
			TP202	D
		STREETSCAPE YK	STREETSCAPE YK 1:200	STREETSCAPE YK 1 : 200 @ A1 05.07.2019 ELEVATION DWG No

ADVERTISED COPY - CITY OF MONASH This copied document is made available for the sole

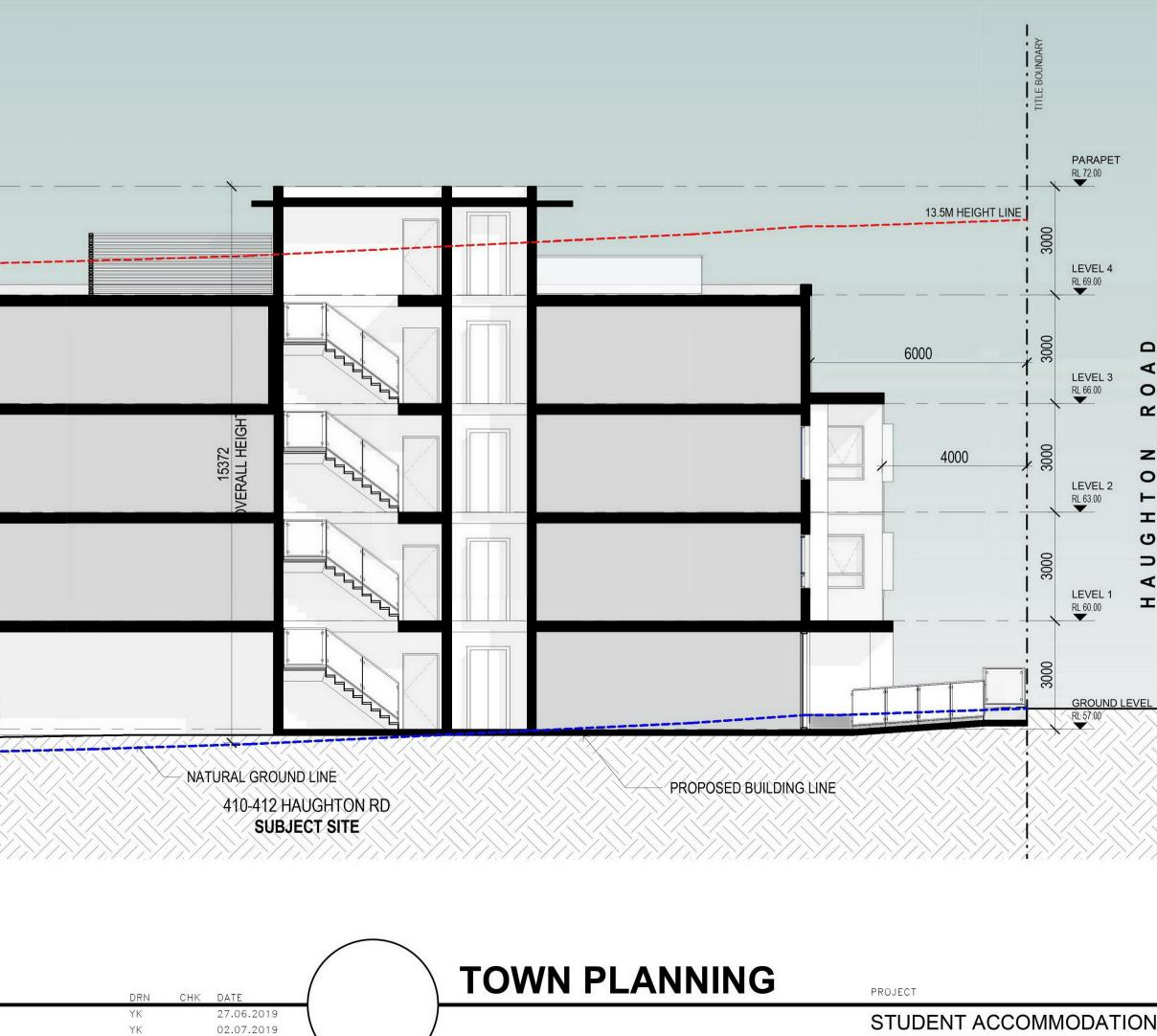
purpose of enabling its consideration and review as part of a planning process under the Planning and Environment Act.

The document must not be used for any purpose

which may breach copyright.



_____ 9000 600MM DEEP -----HORIZONTAL FINS 5000 1800 LANEWAY 5 JEAN AVENUE 2 SECTION 2-2 SCALE 1:100 **TP300** pointarchitedts REV DESCRIPTION ISSUE FOR COORDINATION ISSUE FOR REVIEW В 545 King Street West Melbourne 3003 t : 93295988 f:93294707 e : info@pointarc.com.au C ISSUE FOR TOWN PLANNING © THIS DRAWING IS COPYRIGHT AND REMAINS THE PROPERTY OF POINT ARCHITECTS. THIS DRAWING IS ONLY TO BE USED TO PRODUCE THE PROJECT FOR WHICH THEY WERE INTENDED, ON THE SITE, OR PART OF THE SITE TO WHICH THE DESIGN RELATES. D FOR REVIEW E RESPONSE TO COUNCIL'S RFI



410-412 HAUGHTON ROAD, CLAYTON VIC 3168

 YK
 02.07.2019

 YK
 EG
 05.07.2019

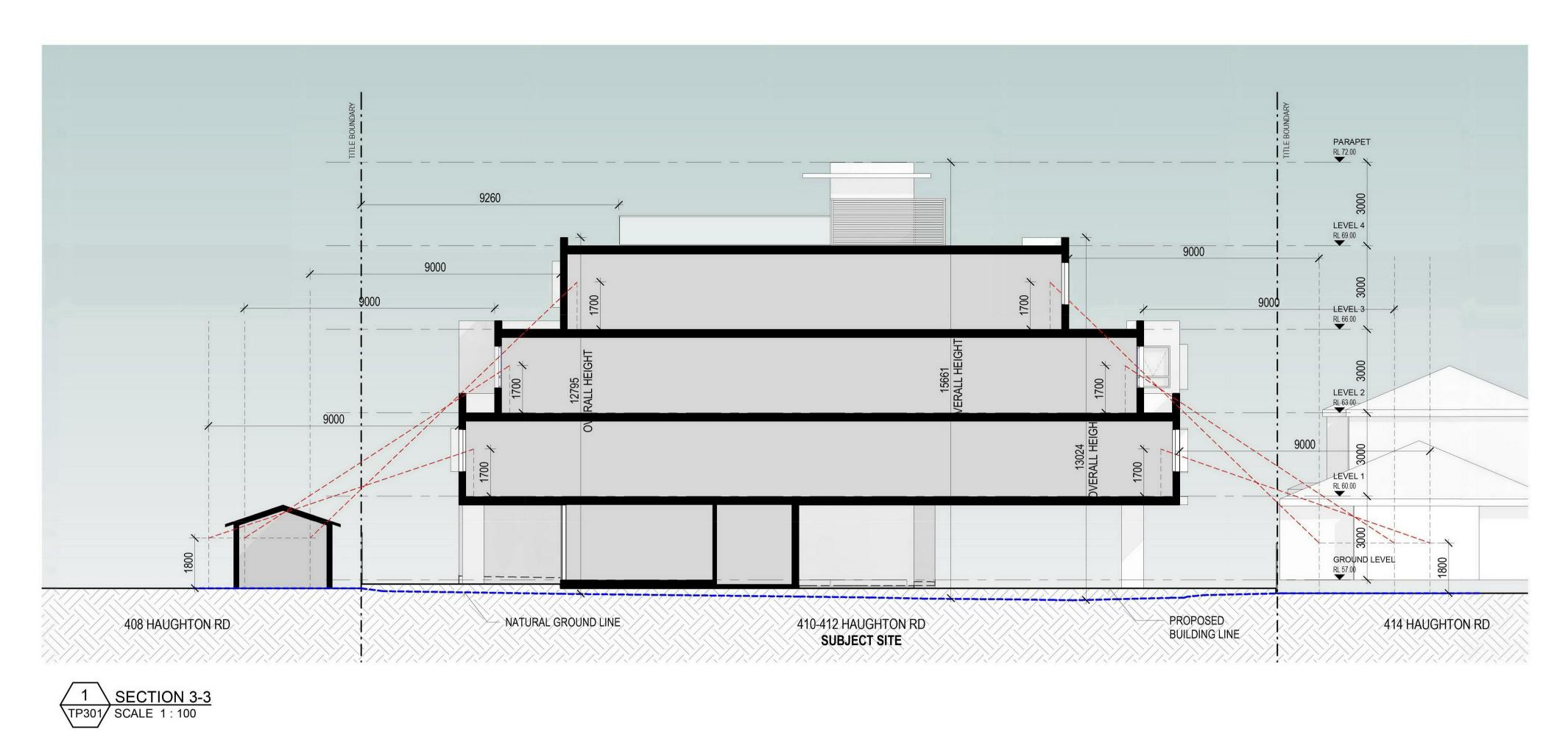
 YK
 EG
 06.09.2019

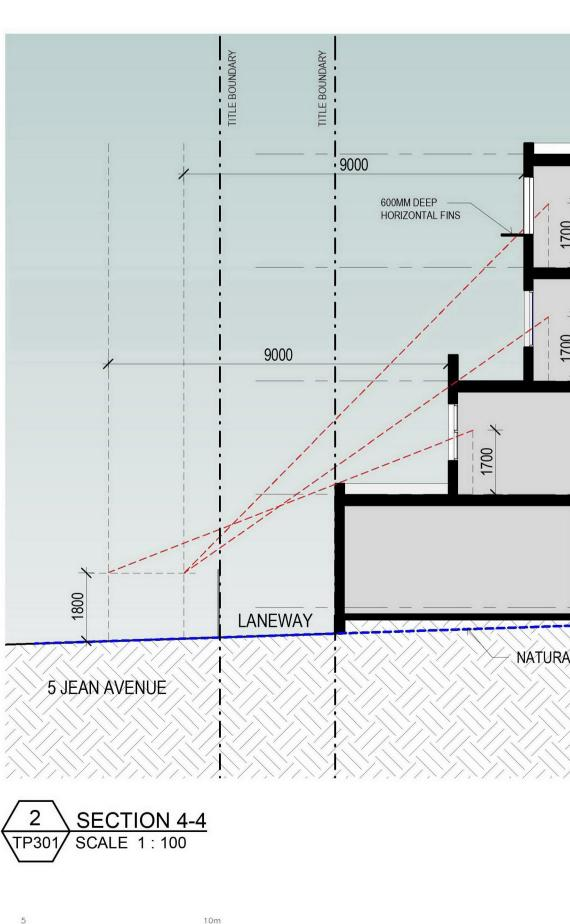
 YK
 EG
 10.09.2019

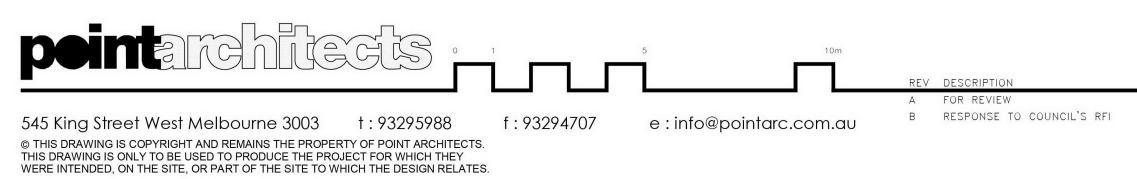
ב	
∢ ⊃	
Y	
_	
z D	
5	
- E	
פ	
5	
A	
E	

	TITLE	DRAWN	SCALE	PLOT DATE	JOB No.
N	SECTIONS-1	YK	1 : 100 @ A1	05.07.2019	984
				DWG NO	
				11 300	

ADVERTISED COPY - CITY OF MONASH This copied document is made available for the sole purpose of enabling its consideration and review as part of a planning process under the Planning and Environment Act. The document must not be used for any purpose which may breach copyright.

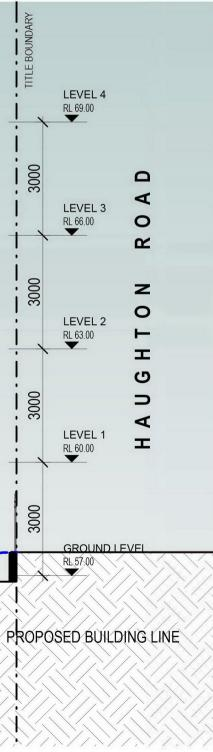




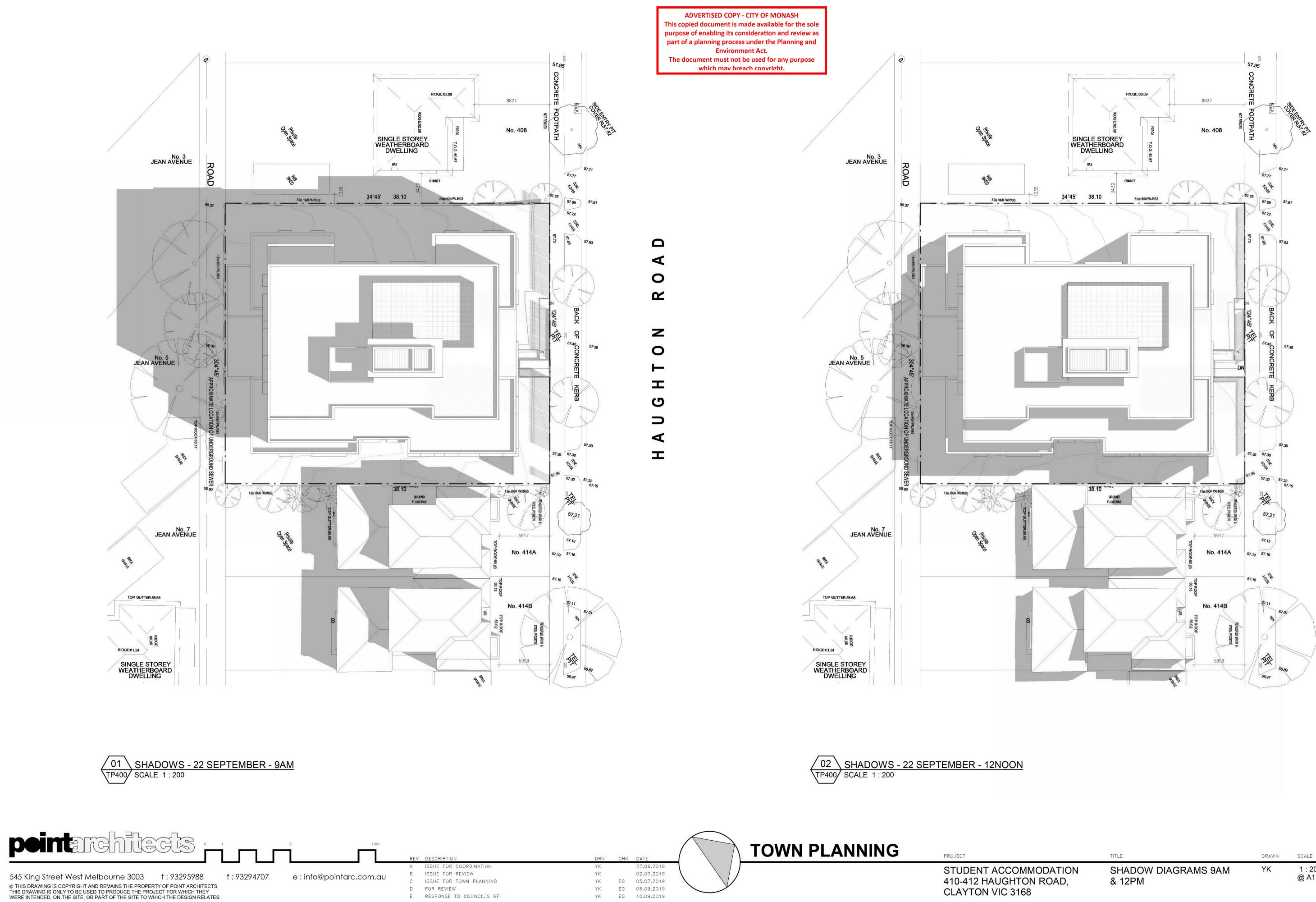


		N	
		11907 DVERALL HEIGH	
12812 WERALL HEIGHT			
L GROUND LINE 410-412 SU	2 HAUGHTON RD		

DRN	СНК	DATE		TOWN PLANNING	PROJECT
ΥK	EG	06.09.2019	\neg \square		STUDE
ΥK	EG	10.09.2019			STUDE
					410-412
					CLAYTO



	TITLE	DRAWN	SCALE	PLOT DATE	JOB No.	
N	SECTIONS-2	YK	1 : 100 @ A1	05.07.2019	984	
				DWG No	REVISION	
				TP301	В	

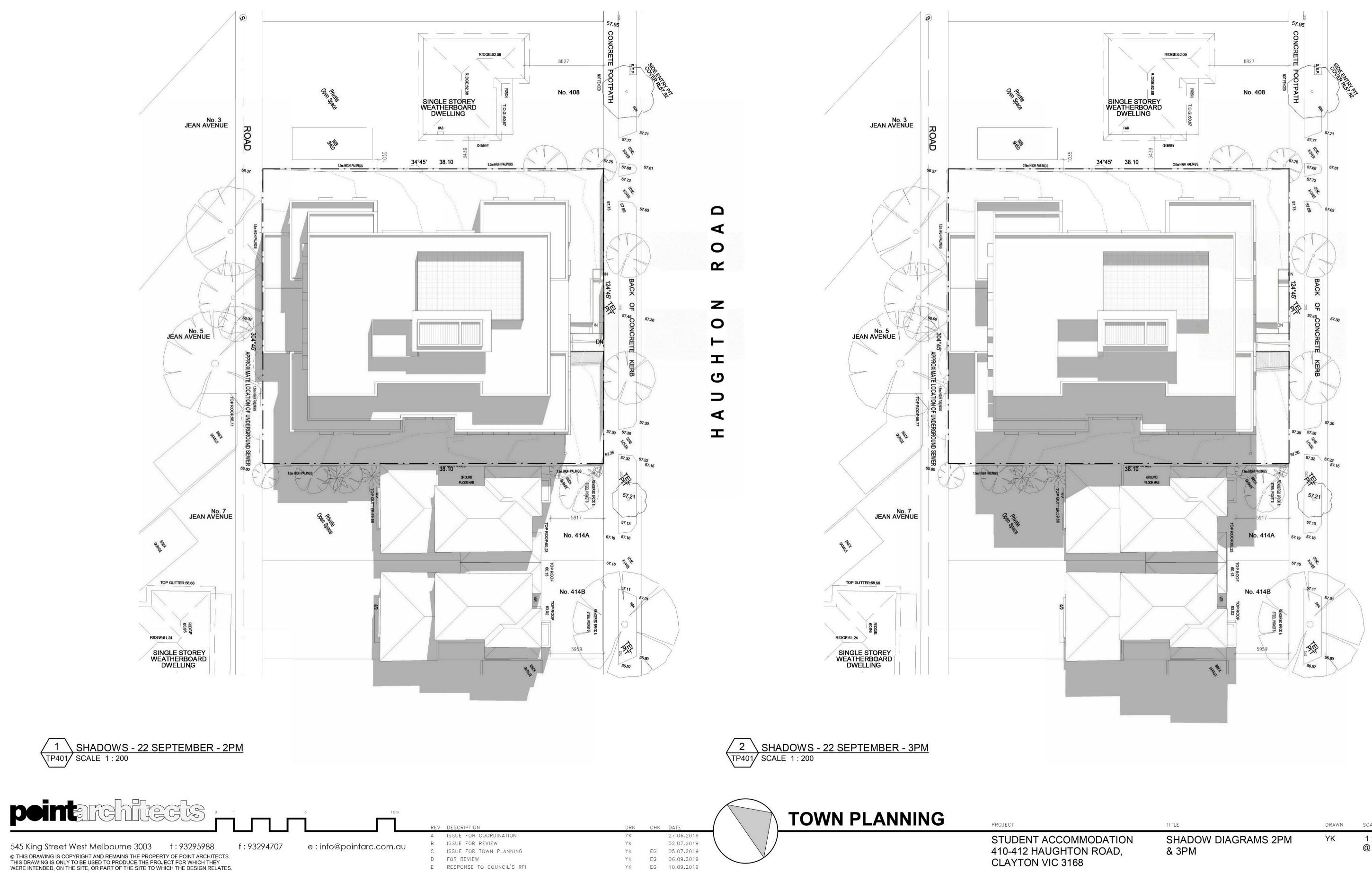


410-412 HAUGHTON ROAD, CLAYTON VIC 3168

A 0 R Ζ 0 F Т G A Т

Ω

	TITLE	DRAWN	SCALE	PLOT DATE	JOB No.
N	SHADOW DIAGRAMS 9AM & 12PM	YK	1 : 200 @ A1	05.07.2019	984
				DWG No	REVISION
				TP400	E



ADVERTISED COPY - CITY OF MONASH This copied document is made available for the sole purpose of enabling its consideration and review as part of a planning process under the Planning and **Environment Act.** The document must not be used for any purpose

which may breach copyright.

4 0 R Ζ 0 ⊢ H G A

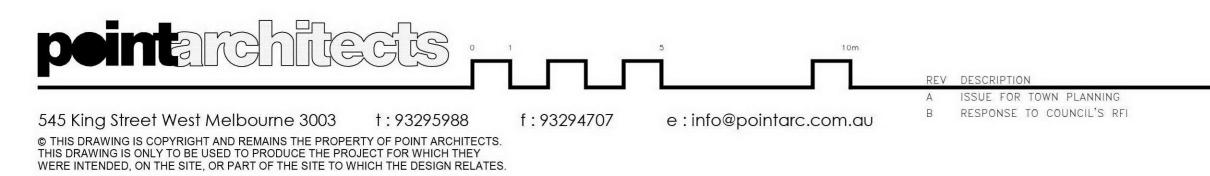
I

Ω

	TITLE	DRAWN	SCALE	PLOT DATE	JOB No.
l	SHADOW DIAGRAMS 2PM & 3PM	YK	1 : 200 @ A1	05.07.2019	984
				DWG No	REVISION
				TP401	E

ADVERTISED COPY - CITY OF MONASH This copied document is made available for the sole purpose of enabling its consideration and review as part of a planning process under the Planning and Environment Act. The document must not be used for any purpose which may breach copyright.





TOWN PLANNING

PROJECT

YK EG 05.07.2019 YK EG 10.09.2019

DATE

СНК

	TITLE	DRAWN	SCALE	PLOT DATE	JOB No.
N	3D RENDER-1	YK	@ A1	05.07.2019	984
				DWG No	REVISION
				TP500	В



	TITLE	DRAWN	SCALE	PLOT DATE	JOB No.	
N	3D RENDER-2	YK	@ A1	05.07.2019	984	
				DWG No	REVISION	
				TP501	В	

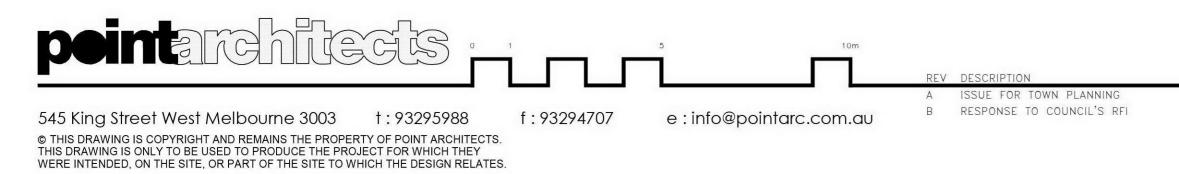


CHK DATE

YK EG 10.09.2019

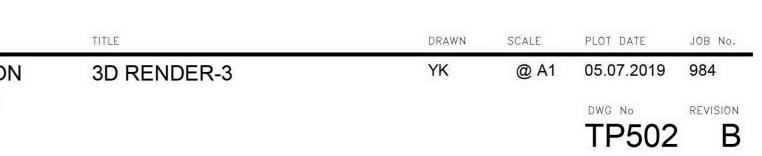
ΥK

EG 05.07.2019



TOWN PLANNING

PROJECT

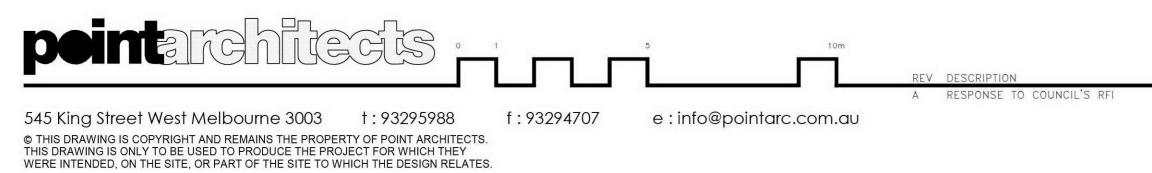




CHK DATE

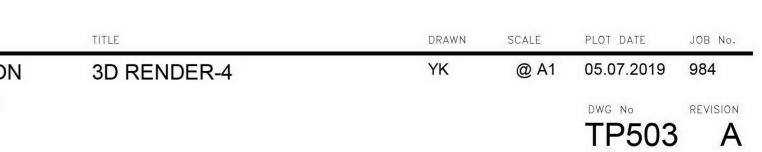
ΥK

EG 10.09.2019



TOWN PLANNING

PROJECT







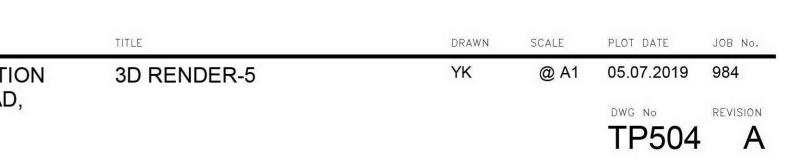
545 King Street West Melbourne 3003 t: 93295988 f: 93294707 © THIS DRAWING IS COPYRIGHT AND REMAINS THE PROPERTY OF POINT ARCHITECTS. THIS DRAWING IS ONLY TO BE USED TO PRODUCE THE PROJECT FOR WHICH THEY WERE INTENDED, ON THE SITE, OR PART OF THE SITE TO WHICH THE DESIGN RELATES.

e : info@pointarc.com.au

ADVERTISED COPY - CITY OF This copied document is made avail purpose of enabling its consideration part of a planning process under th Environment Act. The document must not be used for which may breach copyr

A RESPONSE TO COUNCIL'S RFI

MONASH ilable for the sole ion and review as the Planning and							
for any purpose right.	DRN	СНК	DATE	\bigcap	TOWN PLANNING	G	PROJECT
	ΥK	EG	10.09.2019				STUDENT ACCOMMODAT 410-412 HAUGHTON ROAD CLAYTON VIC 3168






CHK DATE

ΥK

EG 10.09.2019





PROJECT

STUDENT ACCOMMODATION 410-412 HAUGHTON ROAD, CLAYTON VIC 3168

This copied document is made available for the sole purpose of enabling its consideration and review as part of a planning process under the Planning and Environment Act. The document must not be used for any purpose which may breach copyright.

3D RENDER-6

YK

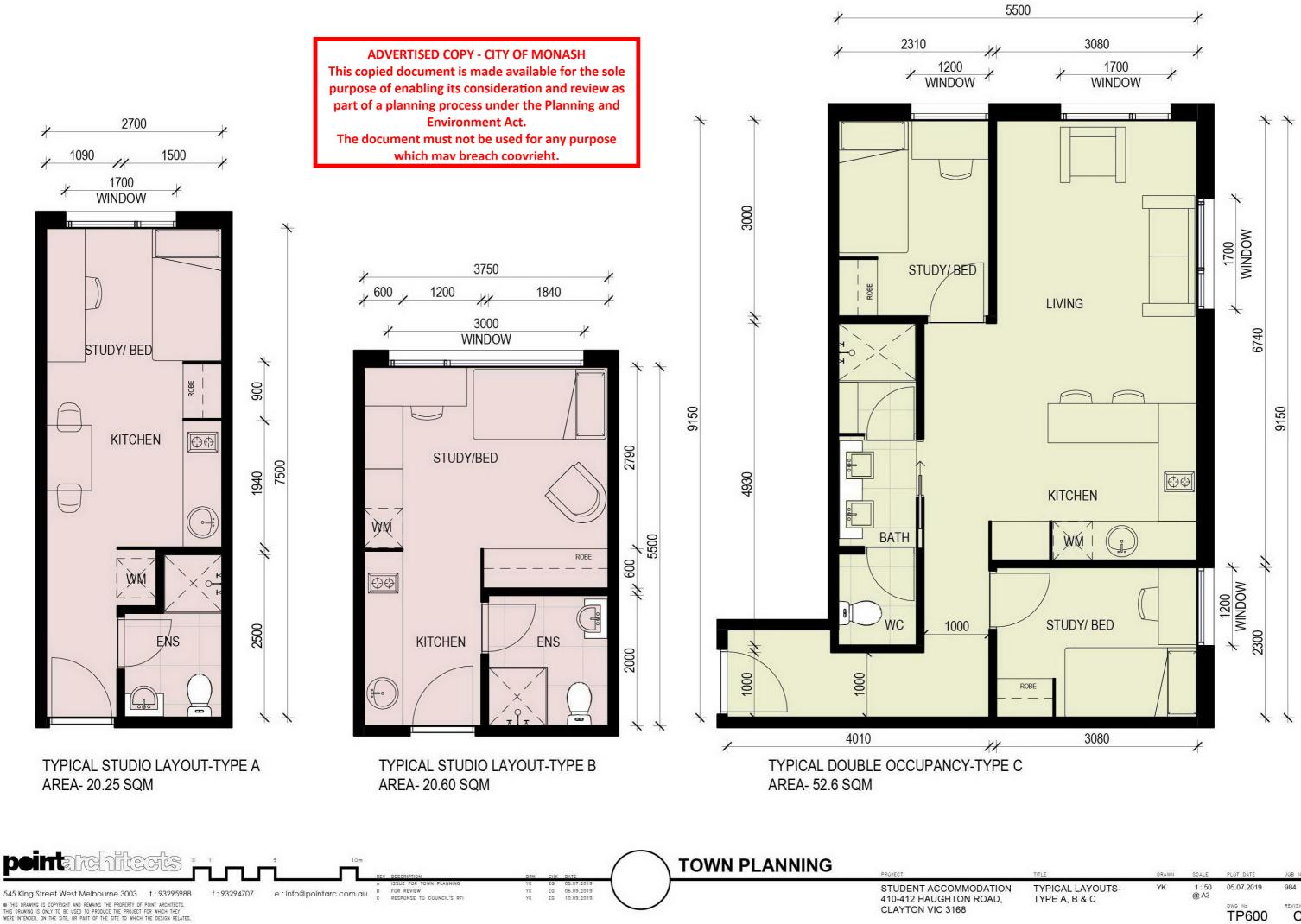
DRAWN SCALE

PLOT DATE @ A1 05.07.2019 984


DWG No

JOB No.





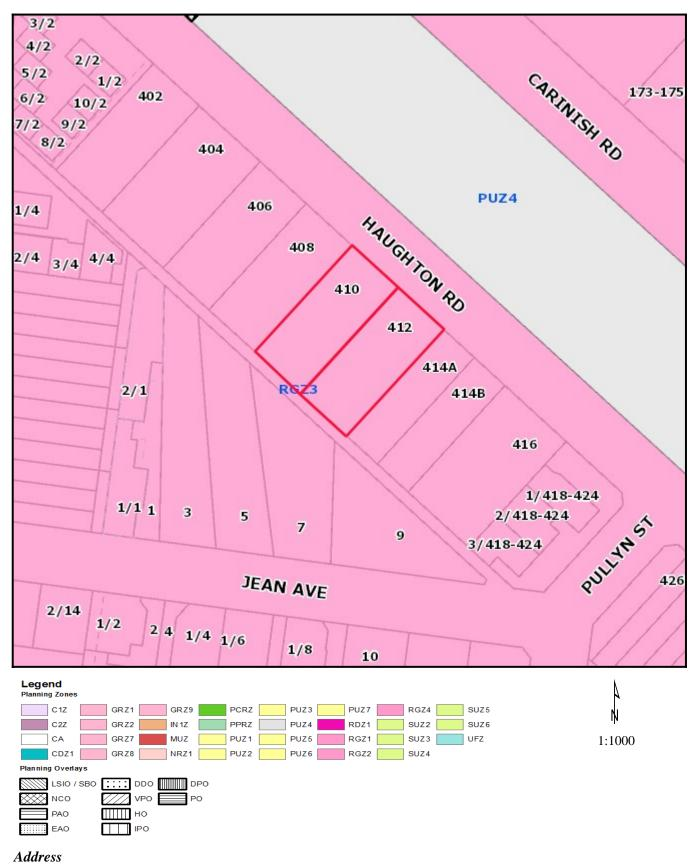
	TITLE	DRAWN	SCALE	PLOT DATE	JOB No.
N	TYPICAL LAYOUTS- TYPE A, B & C	YK	1:50 @A3	05.07.2019	984
	THER, DO			DWG No	REVISION
				TP600	С
					100



Attachment 3: 410 & 412 Haughton Road, Clayton



Planning Overlays and Zones



410-412 Haughton Road CLAYTON VIC 3168

Base data is supplied under Licence from Land Victoria. This map is for general use only and may not be used as proof of ownership, dimensions or any other status. The City of Monash endeavours to keep the information current, and welcomes notification of omissions or inaccuracies.

Attachment 4: 410 & 412 Haughton Road, Clayton



Objector Map

Copyright

Subject land shaded light red. Objector properties shaded dark green and pinpointed.

©





1:2000

The

State of

Victoria.

Disclaimer: This material may be of assistance to you but the State Government of Victoria and its employees do not guarantee that the publication is without flaw of any kind or is wholly appropirate for your purposes and therefore disclaims all liability for any error, loss or consequences which may arise from any information contained in this material.

Legend



Monash

2008.

Copyright Disclaimer:

©

City

This map is for general use only and may not be used as proof of ownership, dimensions or any other status. The user indemnifies the City of Monash against any claims or loss or damage caused or arising out of the use of the information. Use of this site implies the user has read nd acknowledges the Terms of Use, copyright, Disclaimer, and the Privacy Statement of the City of Monash. http://www.monash.vic.gov.au/legal/index.htm

of

CITY OF MONASH